

78 AC SEWARD TWP FARM

SE Corner of Ridge Rd. & Bell Rd. Minooka IL 60447

For more information contact:

Mark Goodwin 1-815-741-2226 mgoodwin@bigfarms.com

Goodwin & Associates Real Estate, LLC is an AGENT of the SELLERS.





County:KendallTownship:SewardGross Land Area:78.66

Property Type: Vacant Farmland

Possible Uses: Agricultural Production, Possible Development

Total Investment: \$8,566,074.00

Unit Price: \$2.50 per Square Foot

Productivity Index (PI): 124.3

Buildings: No Buildings

Zoning: A-1, Agriculture



This 78 acre parcel of vacant farmland is located on the southeast corner of Ridge Road and Bell Road, just north of the city limits in Minooka, IL and just west of the city limits of Shorewood. With I-80 being less than 3 miles away, I-55 less than 6 miles, and US Route 52 about 1 mile, this location aids the develop potential of this property.

Minooka and Shorewood, Illinois are prime spots for real estate development. They're right in the Chicago area, which means excellent access to major roads like I-80 and I-55 – a big plus for residents and businesses alike. The local economy is strong, the population is growing, and there are plenty of job opportunities, driving up demand for good homes, stores, and recreational spaces. On top of that, the natural beauty of lakes and parks in the area adds to its appeal, making it a great place for families and folks looking for a calm yet connected community. Minooka and Shorewood offer a fantastic opportunity for straightforward, sustainable real estate projects.



78 AC Seward Twp FarmSE Corner of Ridge Rd. & Bell Rd. Minooka IL 60447



LISTING DETAILS

GENERAL INFORMATION

Listing Name: 78 AC Seward Twp Farm

Tax ID Number/APN: 09-24-300-009

Possible Uses: Agricultural Production, Possible Development

Zoning: A-1, Agriculture

AREA & LOCATION

School District: Minooka CCSD 201

Location Description: This property is located north of Minooka and east of Shorewood, between US-52 and IL-80, on the

southeast intersection of Ridge Road and Bell Road.

Side of Street: The property is located on the east side of Ridge Road and south side of Bell Road.

Highway Access: The property is 1 mile to US-52, about 2.5 miles to I-80, and less than 5 miles to I-55.

Road Type: Asphalt/Blacktop

Property Visibility: This property is visible from both Ridge Road and Bell Road.

Largest Nearby Street: Ridge Road and US-52

Transportation: The nearest train station is about 15 miles away in Joliet. Midway Airport is about 42 miles away

and O'Hare Airport is about 51 miles away.

LAND RELATED

Tillable Acres:

Lot Frontage (Feet): Ridge Road: Approximately 2,643 feet

Bell Road: Approximately 1,315 feet
Approximately 73.55 Tillable Acres

Buildings: No Buildings
Zoning Description: A-1, Agriculture

Flood Plain or Wetlands: Please see included Wetlands Map provided by Surety Maps.

Topography: Please see included Topographical Maps provided by Surety Maps.

Soil Type: Please see included Soil Maps provided by Surety Maps.

FINANCIALS

Finance Data Year: Tax Year 2022, Payable 2023

 Real Estate Taxes:
 2022 Taxes, Payable 2023: \$2,465.18

 Investment Amount:
 \$8,566,074.00 or \$2.50 per Sq Ft

LOCATION

Address: Minooka, IL 60447

County: Kendall County, IL





PROPERTY MAP







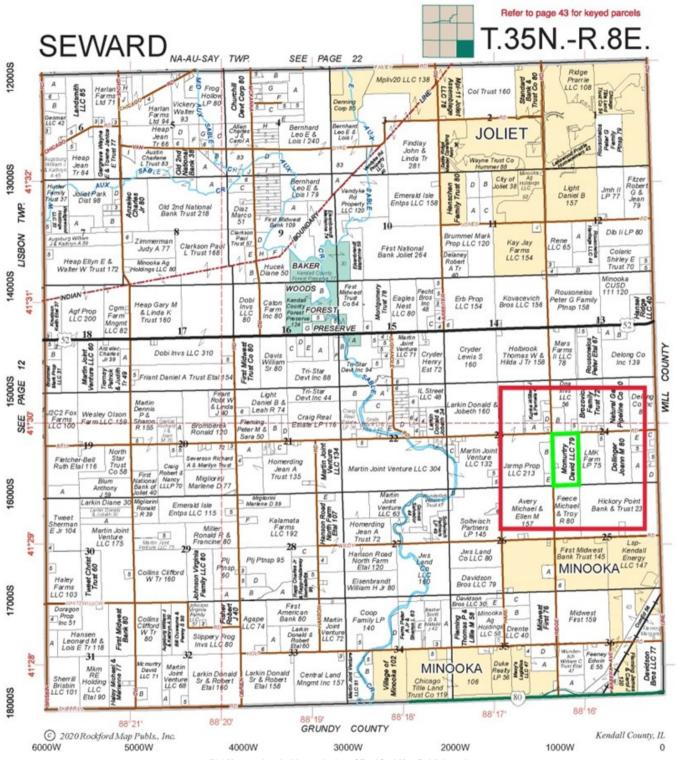
FSA AERIAL MAP OF 78 AC SEWARD TWP FARM

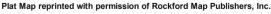






PLAT MAP OF 78 AC SEWARD TWP FARM

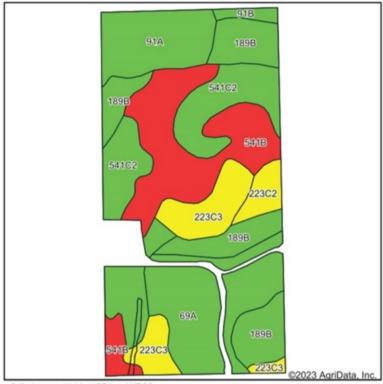


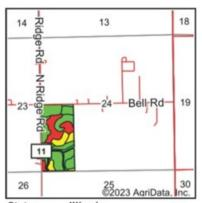






SOIL MAP OF 78 AC SEWARD TWP FARM





Illinois State: County: Kendall Location: 24-35N-8E Township: Seward Acres: 73.55 8/5/2023 Date:







Soils data	provided	by USDA	and NRCS.
------------	----------	---------	-----------

Area Syn	nbol: IL093, Soil Area Version: 19						
Code	Soil Description	Acres	Percent of field	II. State Productivity Index Legend	Corn Bu/A	Soybeans Bu/A	Crop productivity index for optimum management
**541B	Graymont silt loam, 2 to 5 percent slopes	15.65	21.3%		**181	**56	**133
**541C2	Graymont silt loam, 5 to 10 percent slopes, eroded	14.34	19.5%		**170	**53	**125
69A	Milford silty clay loam, 0 to 2 percent slopes	12.95	17.6%		171	57	128
**189B	Martinton silt loam, 2 to 4 percent slopes	12.15	16.5%		**171	**56	**129
91A	Swygert silty clay loam, 0 to 2 percent slopes	8.09	11.0%		158	52	118
**223C3	Varna silty clay loam, 4 to 6 percent slopes, severely eroded	7.45	10.1%		**139	**44	**102
**223C2	Varna silt loam, 4 to 6 percent slopes, eroded	2.05	2.8%		**150	**48	**110
**91B	Swygert silty clay loam, 2 to 4 percent slopes	0.87	1.2%		**156	**51	**117
				Weighted Average	167.5	53.7	124.3

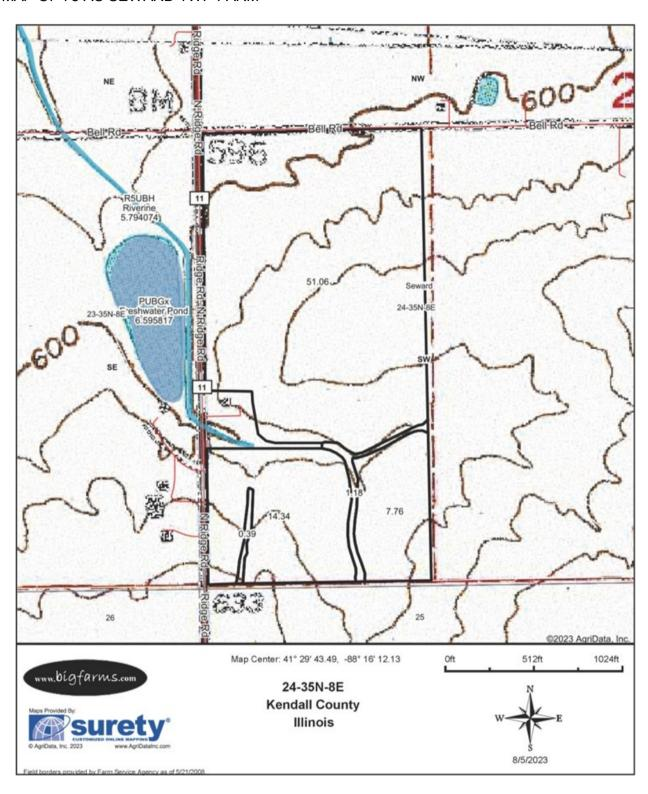
Table: Optimum Crop Productivity Ratings for Illinois Soil by K.R. Olson and J.M. Lang, Office of Research, ACES, University of Illinois at Champaign-Urbana. Version: 1/2/2012 Amended Table S2 B811

Crop yields and productivity indices for optimum management (B811) are maintained at the following NRES web site: http://soilproductivity.nres.illinois.edu/ ** Indexes adjusted for slope and erosion according to Bulletin 811 Table S3
Soils data provided by USDA and NRCS. Soils data provided by University of Illinois at Champaign-Urbana.





TOPO MAP OF 78 AC SEWARD TWP FARM







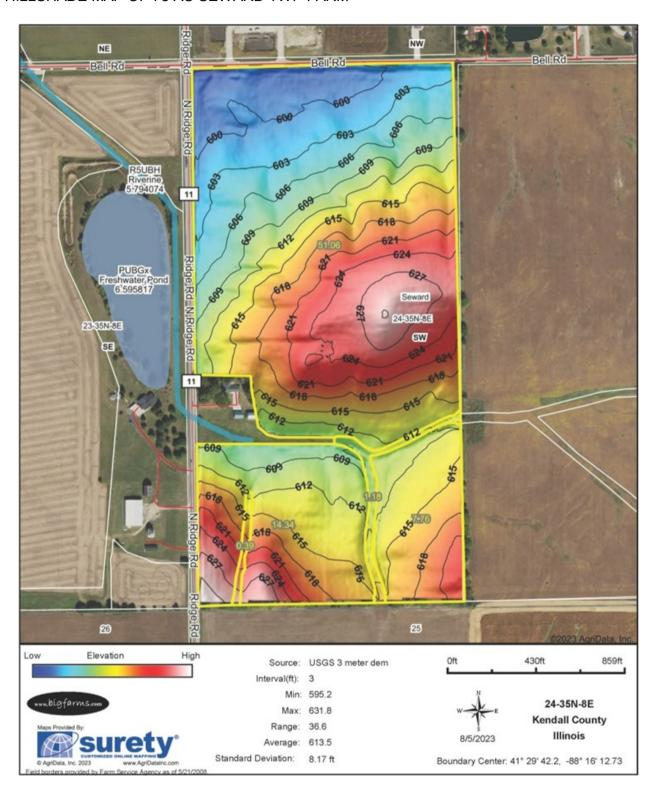
TOPO CONTOURS MAP OF 78 AC SEWARD TWP FARM







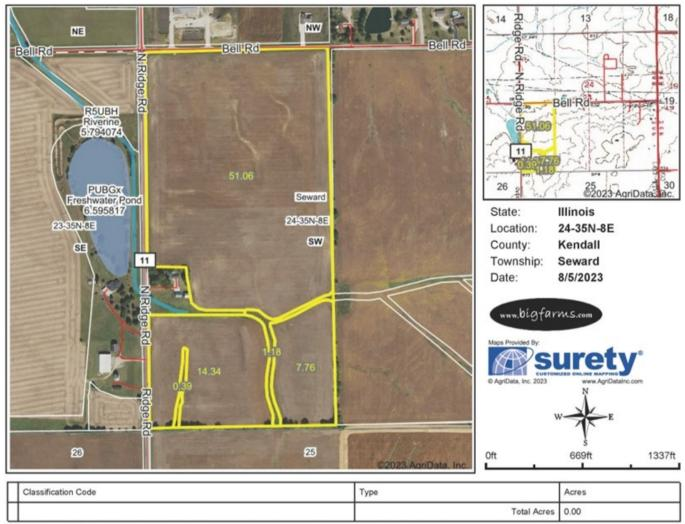
TOPO HILLSHADE MAP OF 78 AC SEWARD TWP FARM







WETLANDS MAP OF 78 AC SEWARD TWP FARM



Data Source: National Wetlands Inventory website. U.S. Dol, Fish and Wildlife Service, Washington, D.C. http://www.fws.gov/wetlands/





MARK GOODWIN PROFESSIONAL BIOGRAPHY

Goodwin & Associates Real Estate, LLC is an experienced Illinois land brokerage firm located in Shorewood, Illinois. We specialize in vacant land sales including farmland and commercial/residential development land. Managing Illinois Land Broker and owner, Mark Goodwin, has extensive background in both agriculture and Real Estate, which provides him the knowledge to effectively negotiate and close transactions.

Since 1996, Mark Goodwin has successfully provided brokerage services to landowners throughout the Midwest earning him the title of Accredited Land Consultant, (ALC) designated by the Realtors Land Institute. Throughout his life experiences Mark has acquired a unique background of understanding both the agricultural side of land sales as well as the development side and has made numerous valuable contacts with land owners, brokers and developers. Mark was awarded Illinois Land Broker of the Year in 2011 by the Illinois RLI Chapter.



AGENCY DISCLOSURE

Goodwin & Associates Real Estate, LLC has previously entered into an agreement with a client to provide certain real estate Illinois brokerage services through a Broker Associate who acts as that client's designated agent. As a result, **Broker Associate will not be acting as your agent but as agent of the seller**.

DISCLAIMER

These materials were prepared by Goodwin & Associates Real Estate, LLC, and contain selected information pertaining to the Property, and do not purport to be all-inclusive or to contain all of the information which prospective investors or users may desire. Additional information and an opportunity to inspect the Property will be made available upon request. Neither the Owner nor Goodwin & Associates Real Estate, LLC, nor any of their respective directors, officers, employees, shareholders or affiliates have made any representation or warranty, express or implied, as to the accuracy or completeness of this Presentation of any of its contents, and no legal commitment or obligation shall arise by reason of the Presentation or its contents. While we obtained the information above from sources we believe to be reliable, we have not verified the occupancy and make no guaranty, warranty or representation about it. It is submitted subject to the possibility of errors, corrections, change of price, or withdrawal without notice. If we have included projections, opinions, assumptions, or estimates they are for the purpose of example only, and may not represent current or future performance of the property. You, your tax, and legal advisers should conduct your own investigations of the property and the transaction.

