

120 AC PEOTONE ROUTE 50 FARM

S Ridgeland Avenue Peotone IL 60468

For more information contact:

Mark Goodwin 1-815-741-2226 mgoodwin@bigfarms.com

Goodwin & Associates Real Estate, LLC is an AGENT of the SELLERS.





County:	Will
Township:	Will
Gross Land Area:	120.00
Property Type:	Agricultural Farmland
Possible Uses:	Agricultural Production
Total Investment:	\$1,800,000.00
Unit Price:	\$15,000 per acre
Productivity Index (PI):	121.7
Buildings:	Farmhouse and buildings are found on S. Ridgeland Ave.
Utilities:	Water Well and Propane Tank on Property
Zoning:	A-1, Agriculture



The 120 acres are located just north of the Peotone city limits with frontage on both S Governor's Highway and S Ridgeland Avenue and has a Soil PI of 121.7 with approximately 115.82 tillable acres. The farm is approximately one mile long from Rt. 50 to Ridgeland Ave. The site is outside the proposed South Suburban Airport. Currently there is a tenant in the farmhouse. The State of Illinois has funded engineering to design the interchange at I-57 and Eagle Lake road for access to the future airport. This 120 acre property is made up of a combined 80 acre and 40 acre parcels of farmland.

Buying land in Peotone, IL, is a great investment due to its small-town charm, proximity to Chicago, and potential for future growth. The area offers a peaceful rural setting while still being close enough to the city for easy access to urban amenities. With plans for infrastructure development, including the proposed South Suburban Airport, Peotone is poised for economic growth, making it an attractive option for those looking to invest in land.



LISTING DETAILS



GENERAL INFORMATION	
Listing Name:	120 AC Peotone Route 50 Farm
Tax ID Number/APN:	80 Acres: 20-21-18-200-002-0000 40 Acres: 20-21-18-100-003-0000
Possible Uses:	The farm has excellent future development potential. Anything from industrial use to commercial to residential. Currently the farm is in Agricultural Production.
Zoning:	A-1, Agriculture
AREA & LOCATION	
School District:	Peotone CUSD 207U
Location Description:	This property is just north of the city limits of Peotone, IL, located just between S Governors Highway and S Ridgeland Avenue which the property has frontage on both. The farm is approximately one mile long.
Site Description:	This property is a combination of two parcels, approximately 80 acres and a connected 40 acres. There is a rectangular-shaped parcel that shares frontage with both S Governors Highway on the west and S Ridgeland Avenue on the east. There is a single family residential lot off of the southeast corner of the property. Off of the southwest corner of the property, there is a multifamily apartment complex and a commercial property.
Side of Street:	This property is located on the east side of S Governors Highway and on the west side of S Ridgeland Avenue.
Highway Access:	This property has frontage with S Governors Highway and I-57 is located about 3 miles to the south and west.
Road Type:	Asphalt/Blacktop
Legal Description:	PART OF THE SW1/4 NW1/4; SE1/4 NW1/4; SW1/4 NE1/4; PART OF THE SE1/4 NE1/4 OF SECTION 18, TOWNSHIP 33 NORTH, 13 EAST, WILL COUNTY, ILLINOIS
Property Visibility:	The property is visible from both S Governors Highway and S Ridgeland Avenue.
Largest Nearby Street:	S Governors Highway
Transportation:	The University Park Metra Train Station is located about 8.3 miles the north. Chicago Midway Airport is located about 33.5 miles away to the north. Chicago O'Hare Airport is located about 55.4 miles away to the north.
LAND RELATED	
Lot Frontage (Feet):	There is approximately 713 feet of frontage on S Governors Highway and approximately 1,315 feet of frontage on S Ridgeland Avenue.
Tillable Acres:	Approximately 115.82 acres of tillable acreage.
Buildings:	The farm has a building site on S. Ridgeland Ave. Farmhouse and old farm buildings. The buildings are currently rented.
Zoning Description:	Currently zoned A-1, Agriculture
Flood Plain or Wetlands:	Other than an approximate 0.39 acres of Freshwater Emergent Wetland on the northern property line, there are no other wetlands. This property is also outside of the 500 year-floodplain.
	Please see the included FEMA and Wetland Maps provided by Surety Maps for more detailed information.
Topography:	Please see included topographical maps provided by Surety Maps.
Soil Type:	50.4% Elliot silt loam (146B) 22.7% Elliot silty clay loam (146B2) 13.6% Ashkum silty clay loam (232A)
	For more detail, please see the included Soil Map provided by Surety Maps.
Available Utilities:	Aqua Illinois is the service provider for Peotone. Utilities are near the site. There is currently a well and propane tank on the property servicing the home on the property.
history	Mark Goodwin



FINANCIALS

Finance Data Year: Real Estate Taxes:

Investment Amount:

LOCATION Address: County: 2022 Taxes, Paid 2023 80 Acre Parcel: \$4,485.52 40 Acre Parcel: \$1,076.32 Total Taxes: \$5,561.84 (\$46.35 per acre) \$1,800,000 or \$15,000 per acre

S Ridgeland Avenue, Peotone, IL 60468 Will County





PROPERTY NOTES

Area Amenities: Peotone Park District Will County Fairgrounds

Other Notable Links & Resources: 2022 Village of Peotone Zoning Map Village of Peotone Comprehensive Plan South Suburban Airport Interactive Map South Suburban Airport Future Airport Property Map South Suburban Airport Status Map





PROPERTY MAP

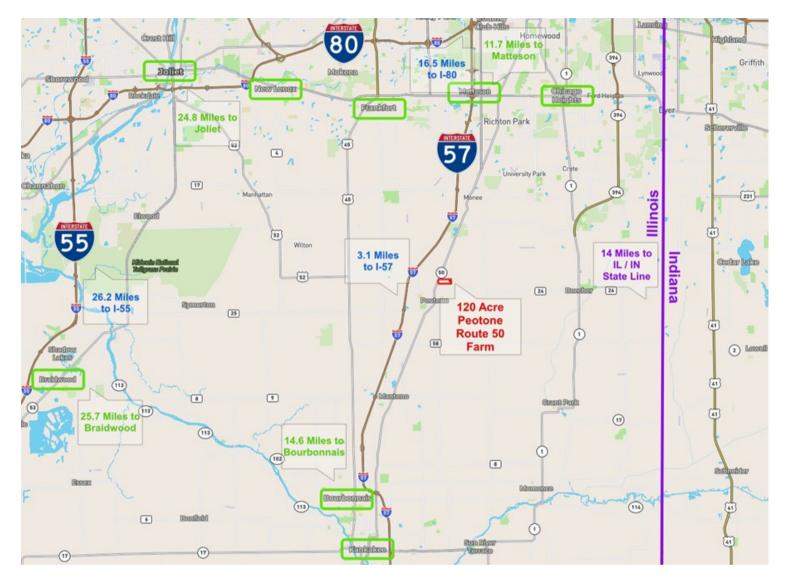




Mark Goodwin Phone: 815-741-2226 mgoodwin@bigfarms.com

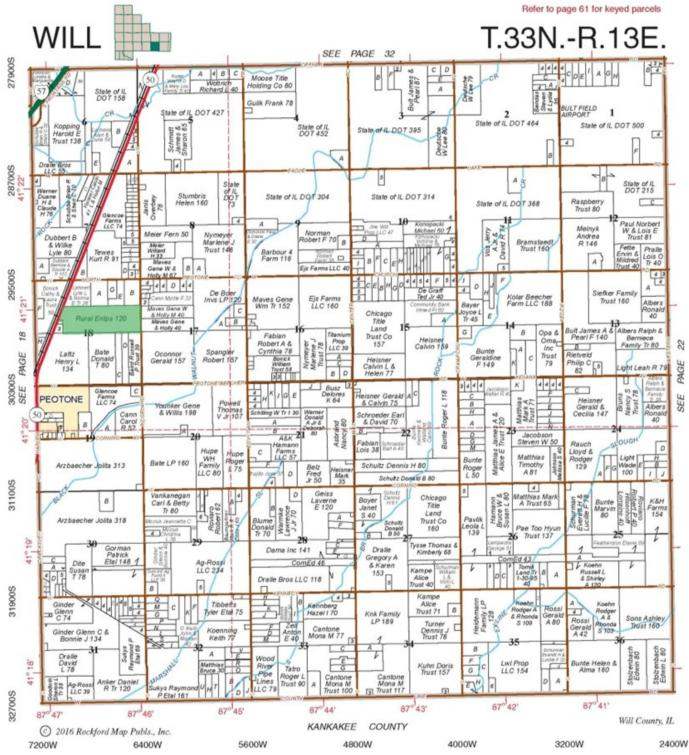
Page 5 of 16

SURROUNDING AREA ROAD MAP





PLAT MAP





Mark Goodwin Phone: 815-741-2226 mgoodwin@bigfarms.com

Page 7 of 16

www.bigfarms.com

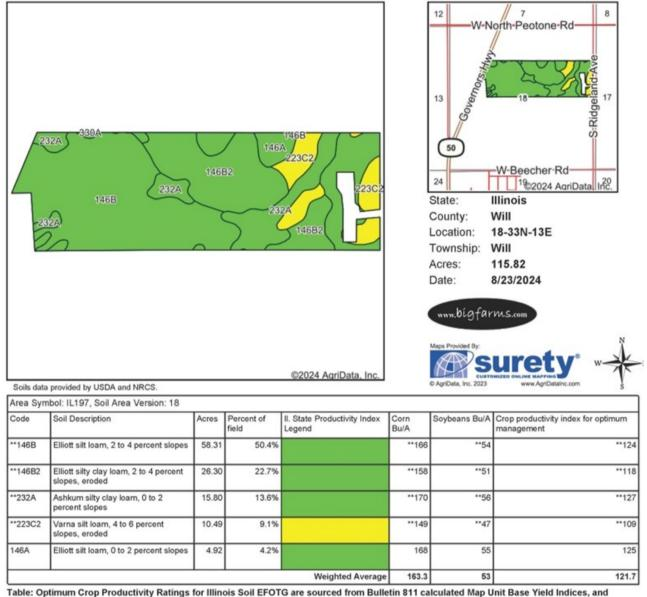


FSA AERIAL MAP





SOIL MAP

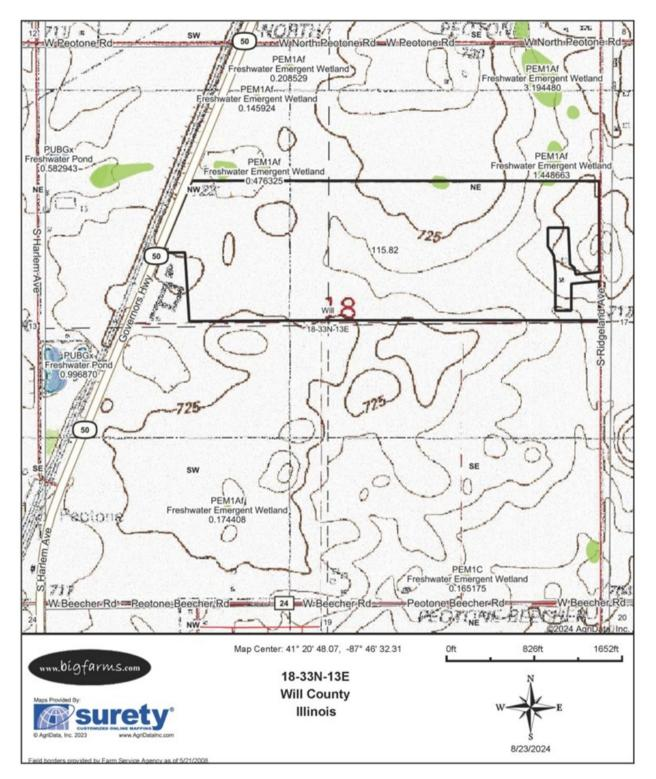


adjusted (Adj) for slope, erosion, flooding, and surface texture. Publication Date: 02-08-2023 Crop yields and productivity (B811 EFOTG) are maintained at the following USDA web site: 2023 Illinois Soil Productivity and Yield Indices:

https://efotg.sc.egov.usda.gov/#/state/IL/documents/section=2&folder=52809 ** Base indexes from Bulletin 811 adjusted for slope, erosion, flooding, and surface texture according to the II. Soils EFOTG



TOPO MAP







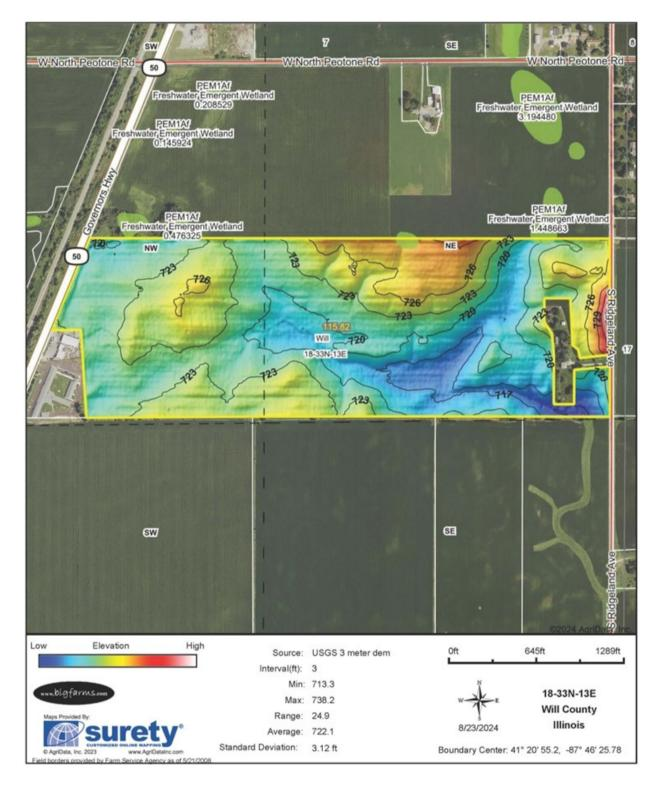
TOPO CONTOURS MAP







TOPO HILLSHADE MAP





WETLAND MAP



Γ	Classification Code	Туре	Acres
	PEM1Af	Freshwater Emergent Wetland	0.39
		Total Acres	0.39

Data Source: National Wetlands Inventory website. U.S. Dol, Fish and Wildlife Service, Washington, D.C. http://www.fws.gov/wetlands/



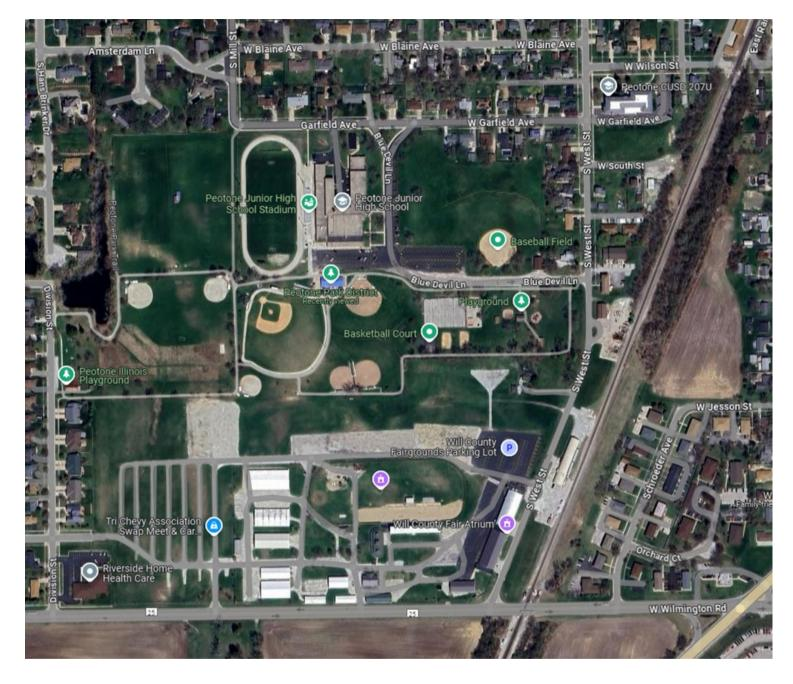
FEMA MAP

S-Harlem"Aver:	WEReotone-Rd	7 Viii OF MINIMAL FLOO 17197C0500 eff. 2019-02	G			eotone Rd S. Kiddeland Ave	SHartem Ave 50 Peotone Map Center: State: County: Location:	2-Beecha	Date:	Bucher Rd Annu Inc. 31 5: 115.82
24	Peotone-Beecher-F	Rd W-Beecher	Rd	24 Peoto	ne:B	Beecher Rd AgriData, Inc.	Township:			W
Name	Reotone-Beecher-F		//	24 Peoto county	2024	Beecher(Rd AqriData) Inc.	Township:	farms. SUR	ety	W S Percent
1111		19/19/	c		2824	AqriData, Inc.	Township:	farms. SUR	ety Ne MAPPING Www.AgriDataInc.com	W S Percent 100%
Name		Number	c	county	2824	AgriData Inc.	Township:	farms. SUR	ety www.AgriDatalinc.com Acres	
Name	ути	Number	c	county	2824	AgriData Inc.	Township:	farms. Sur 223 W	Acres	100%
Name WILL COU	ути	Number		county	2824	NFIP Participation Regular	Township:	farms. Sur 223 W	Acres	100% 100% Percent
Name WILL COU Map Chang	ути	Number		county	2024	NFIP Participation Regular	Township:	farms. Sur 223 W	Acres 115.82 Acres	100% 100% Percent
Name WILL COU Map Chang No	JNTY	Number 170695		county	Desc	AgnData n ²⁰ NFIP Participation Regular Case No.	Township: Maps Provided By O AgriData, Inc. 20	farms. Sur 223 W	Acres 115.82 Acres 0	100% 100% Percent 0%
Name WILL COU Map Chang No Zone	UNTY nge SubType	Number 170695		county	Desc	AgnData n20 NFIP Participation Regular Case No.	Township: Maps Provided By O AgriData, Inc. 20	farms. Sur 223 W	Acres Acres 115.82 Acres Acres 0 Acres	100% 100% Percent 0% Percent
Name WILL COU Map Chang No Zone	UNTY nge SubType	Number 170695		county	Desc	AgnData n20 NFIP Participation Regular Case No.	Township: Maps Provided By O AgriData, Inc. 20	SUP SUP 223 W Total	Acres Acres Acres Acres Acres Acres Acres	100% 100% Percent 0% Percent 100%
Name WILL COU Map Chang No Zone X	UNTY Ige SubType AREA OF MINIMAL FLOC	Number 170695		ounty Mil	Desc	AgnData n20 NFIP Participation Regular Case No.	Township: Maps Provided By O AgriData, Inc. 20	SUP SUP 223 W Total	Acres Acres 115.82 115.82 Acres 0 Acres 0 Acres 115.82 115.82	100% 100% Percent 0% Percent 100% 100%





SATELLITE CAPTURE OF PEOTONE PARK DISTRICT & WILL COUNTY FAIRGROUNDS





MARK GOODWIN PROFESSIONAL BIOGRAPHY

Goodwin & Associates Real Estate, LLC is an experienced Illinois land brokerage firm located in Shorewood, Illinois. We specialize in vacant land sales including farmland and commercial/residential development land. Managing Illinois Land Broker and owner, Mark Goodwin, has extensive background in both agriculture and Real Estate, which provides him the knowledge to effectively negotiate and close transactions.

Since 1996, Mark Goodwin has successfully provided brokerage services to landowners throughout the Midwest earning him the title of Accredited Land Consultant, (ALC) designated by the Realtors Land Institute. Throughout his life experiences Mark has acquired a unique background of understanding both the agricultural side of land sales as well as the development side and has made numerous valuable contacts with land owners, brokers and developers. Mark was awarded Illinois Land Broker of the Year in 2011 by the Illinois RLI Chapter.



www.bigfarms.com

AGENCY DISCLOSURE

Goodwin & Associates Real Estate, LLC has previously entered into an agreement with a client to provide certain real estate Illinois brokerage services through a Broker Associate who acts as that client's designated agent. As a result, **Broker Associate will not be acting as your agent but as agent of the seller**.

DISCLAIMER

These materials were prepared by Goodwin & Associates Real Estate, LLC, and contain selected information pertaining to the Property, and do not purport to be all-inclusive or to contain all of the information which prospective investors or users may desire. Additional information and an opportunity to inspect the Property will be made available upon request. Neither the Owner nor Goodwin & Associates Real Estate, LLC, nor any of their respective directors, officers, employees, shareholders or affiliates have made any representation or warranty, express or implied, as to the accuracy or completeness of this Presentation of any of its contents, and no legal commitment or obligation shall arise by reason of the Presentation or its contents. While we obtained the information above from sources we believe to be reliable, we have not verified the occupancy and make no guaranty, warranty or representation about it. It is submitted subject to the possibility of errors, corrections, change of price, or withdrawal without notice. If we have included projections, opinions, assumptions, or estimates they are for the purpose of example only, and may not represent current or future performance of the property. You, your tax, and legal advisers should conduct your own investigations of the property and the transaction.

